

OVERVIEW



GOAL

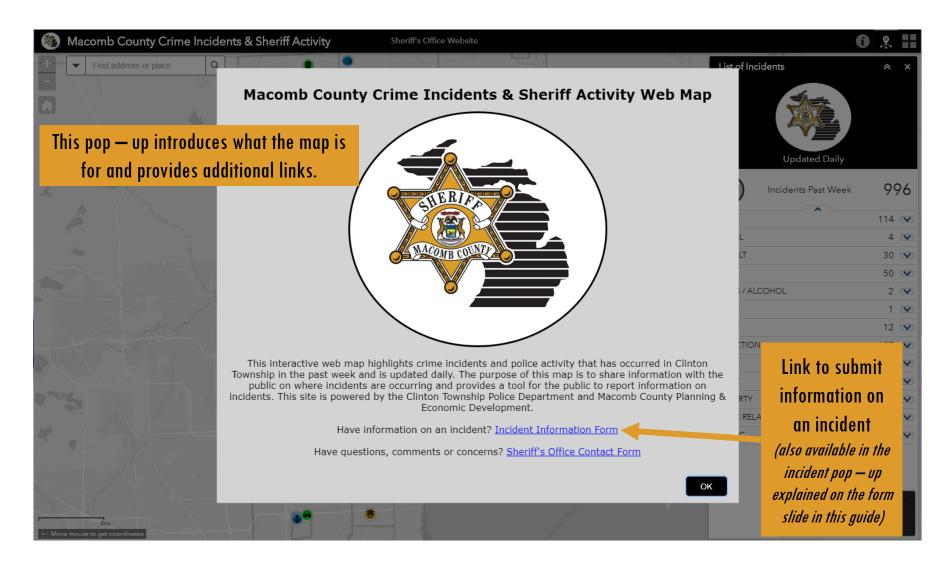
- Provide a tool for the public to see what's occurring in the community and how the police department is working to keep them safe.
- Through sharing sheriff activity and crime incidents in a user friendly interface, the public is able to see what's occurring around them and submit information on incidents that have occurred.

DATA

- Sheriff activity and crime incident data shows what happened in the past week and is updated daily.
- Due to sensitive nature of ongoing investigations and certain crime incidents, not all incidents are shown.
- Tracked by the Macomb County Sheriff's Office and powered by the Macomb County Planning & Economic Development.

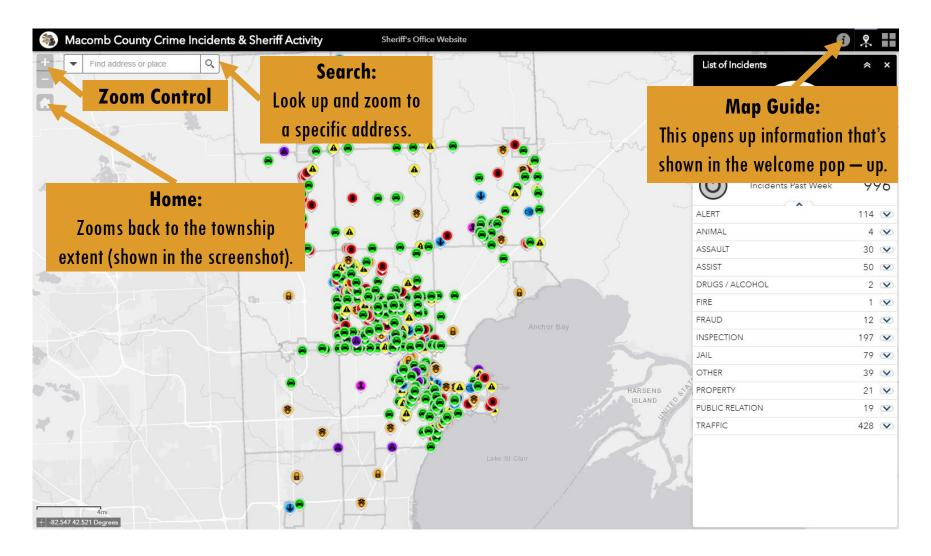
WELCOME POP - UP





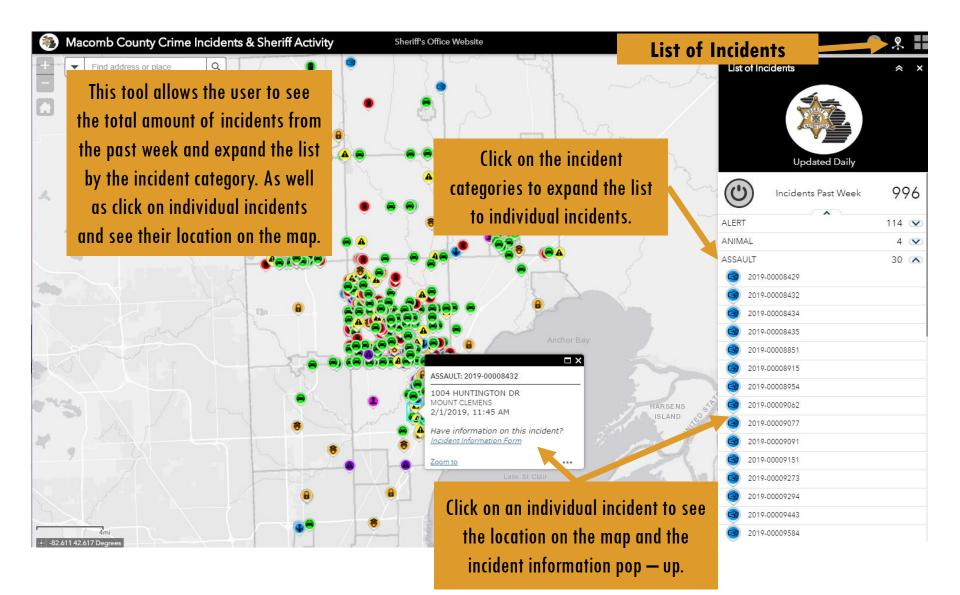
BASIC FEATURES





LIST OF INCIDENTS





BASEMAP GALLERY





INCIDENT POP – UP & FORM



Sheriff's Office Crime Incidents & Sheriff Activity - Web App

If you have information on a specific incident follow these steps to submit information to the Clinton Township Police Department via the web map. The link to the form is also available via the welcome pop. *All information submitted is confidential.*

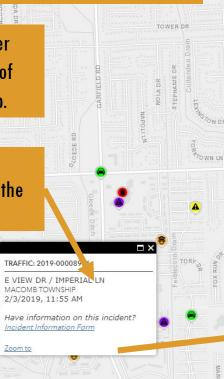
1) Find the incident on the map by either searching an address, browsing the list of incidents tool, or zooming into the map.

CROFTON DR

ASHTONDR

2) Click on the specific incident so the information pop — up appears, then click the link "Incident Information Form".

3) Information from the pop — up in the map will automatically populate the from with information on the incident.



Macomb County Crime Incident Information Submission Form

This form is for the public citizens of Macomb County to submit any valid information on a crime incident that occurred for the Macomb County Sheriff's Office. The form and all information submitted is confidential.

* Required

Email address *

Your email

Back to the Crime Map: GIS.MacombGov.Org/GO/Sheriff_CrimeMap



Incident Number?

This is the unique incident number for all crime incidents in Macomb County. This is the best way to identify exactly what incident the information pertains to. This will be auto populated if linked from the Crime Incidents web map.

2019-00008986

Type of Incident?

The type of incident the information relates to. This will be auto populated if linked from the Crime

MOBILE FRIENDLY



